

## India Meteorological Department (Ministry of Earth Sciences)

#### **BULLETIN NO. 35 (ARB/01/2023)**

TIME OF ISSUE: 1645 HOURS IST DATED: 10.06.2023

FROM: INDIA METEOROLOGICAL DEPARTMENT (FAX NO. 24643965/24699216/24623220)

TO: CONTROL ROOM, NDM, MINISTRY OF HOME AFFAIRS (FAX.NO. 23093750)

**CONTROL ROOM NDMA (FAX.NO. 26701729)** 

**CABINET SECRETARIAT (FAX.NO.23012284, 23018638)** 

PS TO HON'BLE MINISTER FOR S & T AND EARTH SCIENCES (FAX NO.23316745)

SECRETARY, MOES (FAX NO. 24629777)

H.Q. (INTEGRATED DEFENCE STAFF AND CDS) (FAX NO. 23005137/23005147)

**DIRECTOR GENERAL, DOORDARSHAN (23385843)** 

**DIRECTOR GENERAL, AIR (23421105, 23421219)** 

**PIB MOES (FAX NO. 23389042)** 

**UNI (FAX NO. 23355841)** 

D.G. NATIONAL DISASTER RESPONSE FORCE (NDRF) (FAX NO. 26105912, 2436 3260)

**DIRECTOR, PUNCTUALITY, INDIAN RAILWAYS (FAX NO. 23388503)** 

CHIEF SECRETARY, KERALA (FAX NO. 0471-2327176)

ADMINISTRATOR, LAKSHADWEEP ISLANDS (FAX NO. 0413-262184)

CHIEF SECRETARY, TAMILNADU (FAX NO. 044-25672304)

CHIEF SECRETARY, GOA (FAX NO. 0832-2415201)

CHIEF SECRETARY, KARNATAKA (FAX NO. 080-22258913)

CHIEF SECRETARY, MAHARASHTRA (FAX NO. 022- 22028594)

CHIEF SECRETARY, GUJARAT (FAX NO. 079-23250305)

CHIEF SECRETARY, DAMAN & DIU (FAX NO. 0260-2230775)

CHIEF SECRETARY, DADRA & NAGAR HAVELI (FAX NO. 0260-2645466)

# Sub: A) Very Severe Cyclonic Storm "Biparjoy" (pronounced as "Biporjoy") over eastcentral Arabian Sea

B) Well Marked Low Pressure Area over Southeast Bangladesh and neighbourhood

## A) Very Severe Cyclonic Storm "Biparjoy" (pronounced as "Biporjoy") over eastcentral Arabian Sea

The very severe cyclonic storm "Biparjoy" (pronounced as "Biporjoy") over eastcentral Arabian Sea moved nearly northwards with a speed of 3 kmph during past 6-hours and lay centered at 1430 hours IST of today, the 10th June, 2023 over the same region near latitude 16.9°N and longitude 67.4°E, about 700 km west-northwest of Goa, 620 km west-southwest of Mumbai, 580 km south-southwest of Porbandar and 890 km south of Karachi.

It is very likely to intensify further into an extremely severe cyclonic storm during next 12 hours. It is likely to move north-northeastwards during next 24 hours and then gradually north-northwestwards during subsequent 3 days.

Forecast track and intensity are given below:

Date/Time(IST)		Maximum sustained surface	Category of cyclonic
	(Lat. <sup>0</sup> N/ long. <sup>0</sup> E)	wind speed (Kmph)	disturbance
10.06.23/1430	16.9/67.4	145-155 Gusting To 170	Very Severe Cyclonic Storm
10.06.23/1730	17.1/67.4	155-165 Gusting To 180	Very Severe Cyclonic Storm
10.06.23/2330	17.5/67.6	165-175 Gusting To 195	Extremely Severe Cyclonic Storm
11.06.23/0530	17.9/67.7	165-175 Gusting To 195	Extremely Severe Cyclonic Storm
11.06.23/1130	18.3/67.7	165-175 Gusting To 195	Extremely Severe Cyclonic Storm
11.06.23/2330	19.1/67.6	155-165 Gusting To 180	Very Severe Cyclonic Storm
12.06.23/1130	19.8/67.5	150-160 Gusting To 175	Very Severe Cyclonic Storm
12.06.23/2330	20.4/67.4	145-155 Gusting To 170	Very Severe Cyclonic Storm
13.06.23/1130	21.0/67.3	135-145 Gusting To 160	Very Severe Cyclonic Storm
13.06.23/2330	21.6/67.1	125-135 Gusting To 150	Very Severe Cyclonic Storm
14.06.23/1130	22.3/66.9	115-125 Gusting To 140	Very Severe Cyclonic Storm
14.06.23/2330	22.9/66.9	105-115 Gusting To 125	Severe Cyclonic Storm
15.06.23/1130	23.5/67.1	95-105 Gusting To 115	Severe Cyclonic Storm

## (i) Wind warning:

- **10<sup>th</sup> June:** Gale wind speed reaching 145-155 kmph gusting to 170 kmph is prevailing over eastcentral & adjoining areas of westcentral Arabian Sea and likely to increase becoming 165-175 kmph gusting to 165 kmph from night. Gale wind speed reaching 80-90 kmph gusting to 100 kmph is likely to prevail over adjoining areas of northeast Arabian Sea.
- 11<sup>th</sup> June: Gale wind speed reaching 165-175 kmph gusting to 195 kmph is likely to prevail over eastcentral and adjoining westcentral & northeast Arabian Sea and becoming 155-165 kmph gusting to 180 kmph over the region form night.
- **12<sup>th</sup> June:** Gale wind speed reaching 150-160 kmph gusting to 175 kmph is likely to prevail over northeast and adjoining central Arabian Sea and becoming 145-155 kmph gusting to 170 kmph from evening.
- 13<sup>th</sup> June: Gale wind speed reaching 135-145 kmph gusting to 160 kmph is likely to prevail over northeast and adjoining northwest & central Arabian Sea and decrease thereafter to become 125-135 kmph gusting to 150 kmph from evening.
- **14**<sup>th</sup> **June:** Gale wind speed reaching 115-125 kmph gusting to 140 kmph is likely to prevail over northeast and adjoining northwest Arabian Sea and decrease thereafter to become 105-115 kmph gusting to 125 kmph from evening. Gale wind speed reaching 70-80 kmph gusting to 90 kmph over adjoining areas of central Arabian Sea.
- **15<sup>th</sup> June:** Gale wind speed reaching 95-105 kmph gusting to 115 kmph is likely to prevail over northeast and adjoining northwest Arabian Sea and Squally wind speed reaching 50-60 kmph gusting to 70 kmph over adjoining areas of central Arabian Sea.

### Along & off Saurashtra & Kutch coasts:

Squally wind speed reaching 35-45 kmph gusting to 55 kmph is likely to prevail on 10<sup>th</sup> June and likely to increase becoming 40-50 kmph gusting to 60 kmph on 11<sup>th</sup> June, 45-55 kmph gusting to 65 kmph during 12<sup>th</sup> and 50-60 kmph gusting to 70 kmph during 13<sup>th</sup> to 15<sup>th</sup> June.

#### (ii) Sea condition

- 10<sup>th</sup> June: Sea condition is likely to be phenomenal over eastcentral & adjoining areas of westcentral Arabian Sea. Very rough to high sea condition is likely to prevail over adjoining areas of northeast Arabian Sea.
- 11<sup>th</sup> June: Sea condition is likely to be phenomenal over eastcentral and adjoining westcentral & northeast Arabian Sea.

12<sup>th</sup> June: Sea condition is likely to be phenomenal over northeast and adjoining central Arabian Sea.

13<sup>th</sup> June: Sea condition is likely to be phenomenal over northeast and adjoining northwest & central Arabian Sea

14<sup>th</sup> June: Sea condition is likely to be phenomenal to very high over northeast and adjoining northwest Arabian Sea and high to very rough sea condition is likely over adjoining areas of central Arabian Sea.

15<sup>th</sup> June: Sea condition is likely to be very high to high over northeast and adjoining northwest Arabian Sea and very rough to rough sea condition is likely over adjoining areas of central Arabian Sea.

#### Along & off Saurashtra & Kutch coasts:

Sea condition is likely to be rough on 10<sup>th</sup> June and likely to become rough to very rough during 11<sup>th</sup> to 15<sup>th</sup> June.

### (iii) Warning for Fishermen and Offshore & Onshore Industries (Graphics Attached)

- Total suspension of fishing operations over
  - o eastcentral and adjoining westcentral Arabian Sea till 15<sup>th</sup> June.
  - o north and adjoining central Arabian Sea during 12<sup>th</sup> -15<sup>th</sup> June
- Fishermen are advised not to venture into:
  - Central Arabian Sea till 15<sup>th</sup> June.
  - O North Arabian Sea during 12<sup>th</sup> -15<sup>th</sup> June.
  - O Along & off Saurashtra & Kutch coasts during 10<sup>th</sup> to 15<sup>th</sup> June.
- Those out at sea are advised to return to coast.
- ➤ Judicious regulation of offshore and onshore activities.

## B) Well Marked Low Pressure Area over Southeast Bangladesh & neighbourhood

The well marked low pressure area over Northeast Bay of Bengal and adjoining areas of Southeast Bangladesh lay over southeast Bangladesh and neighbourhood at 1430 hours IST of today, the 10th June, 2023. It is likely to move nearly northwards and weaken into a low pressure area during next 12 hours.

#### (i) Wind warning:

Squally weather with wind speed reaching 35-45 kmph gusting to 55 kmph is likely to prevail over northeast Bay of Bengal till evening of 10<sup>th</sup> June.

#### (ii) Sea condition

Sea condition is likely to be rough over northeast Bay of Bengal till evening of 10<sup>th</sup> June.

#### (iii) Fishermen Warning (Graphics Attached)

Fishermen are advised not to venture into northeast Bay of Bengal till evening of 10<sup>th</sup> June.

The systems are under continuous surveillance and the next message will be issued at 2030 hours IST of today, the 10<sup>th</sup> June, 2023.

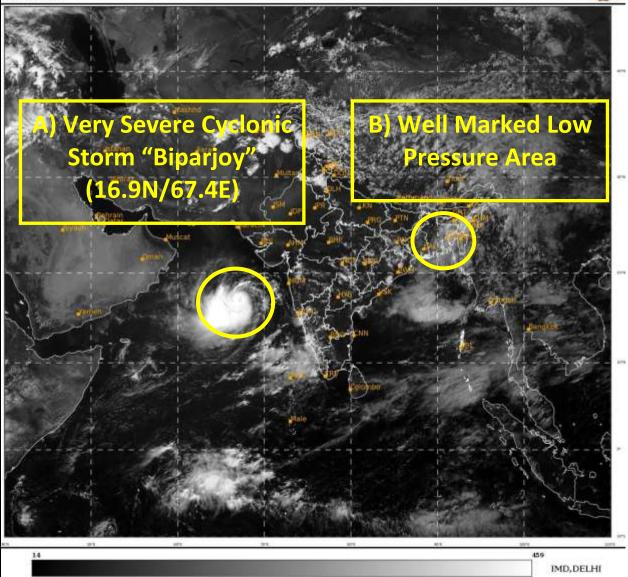
(Ananda Kumar Das)

## Scientist F, Cyclone Warning Division, New Delhi

Copy to: ACWC Kolkata/ ACWC Chennai/ CWC Bhubaneswar/CWCVisakhapatnam/CWC Ahmedabad/ MO Port Blair/MC Raipur/MC Bhopal/MC Hyderabad/RMC Nagpur

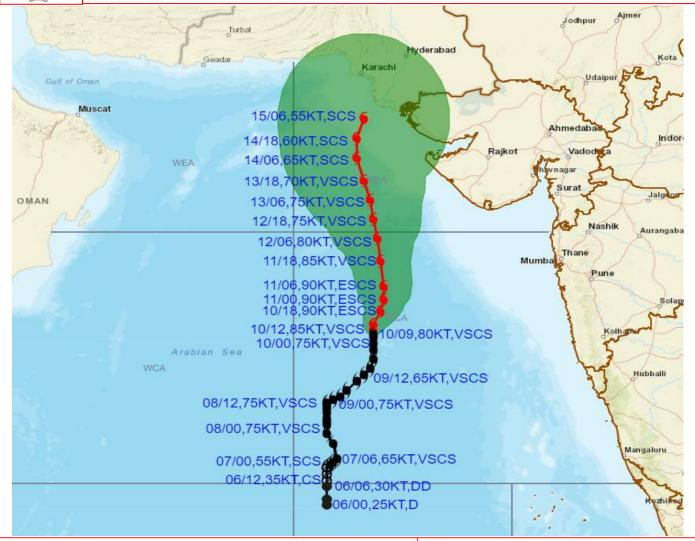
*LEGEND*: **Heavy Rainfall**: 64.5 to 115.5mm, **Very Heavy Rainfall**: 115.6 to 204.4mm **Most Places**: more than 76% of total stations, **Isolated Places**: Less than 25% of total







**OBSERVED AND FORECAST TRACK ALONGWITH CONE OF UNCERTAINITY OF VERY** SEVERE CYCLONIC STORM "BIPARJOY" OVER EASTCENTRAL ARABIAN SEA BASED ON 0900 UTC (1430 IST) OF 10<sup>TH</sup> JUNE 2023.



DATE/TIME IN UTC IST=UTC + 0530

L: LOW PRESSURE AREA

WML: WELL MARKED LOW PRESSURE AREA

D: DEPRESSION (17-27 KT)

DD: DEEP DEPRESSION (28-33 KT) CS: CYCLONIC STORM (34-47 KT)
SCS: SEVERE CYCLONIC STORM (48-63KT)
VSCS: VERY SEVERE CYCLONIC STORM (64-89 KT)

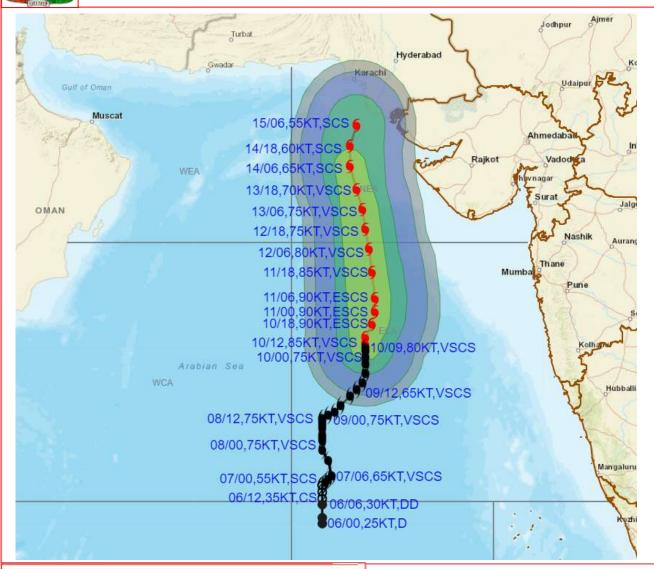
ESCS: EXTREMELY SEVERE CYCLONIC STORM (90-119 KT)
SuCS: SUPER CYCLONIC STORM P 120 KT)



Forecast	DISTANCE(KM) AND DIRECTION FROM STATIONS				
Date and Time	PORBANDAR	BOMBAY / COLABA	GOA/PANJIM	KARACHI AIRPORT	MASIRAH
11.06.23/0600	420, SSW	550, W	730, WNW	730, S	960, ESE
12.06.23/0600	300, SW	570, W	830, NW	560, S	900, E
13.06.23/0600	260, WSW	630, WNW	930, NW	430, S	870, E
14.06.23/0600	300, WNW	730, WNW	1060, NW	290, S	850, ENE
15.06.23/0600	330, NW	780, NW	1130, NW	150, S	900, ENE



OBSERVED AND FORECAST TRACK ALONGWITH QUADRANT WIND DISTRIBUTION OF VERY SEVERE CYCLONIC STORM "BIPARJOY" OVER EASTCENTRAL ARABIAN SEA BASED ON 0900 UTC (1430 IST) OF 10TH JUNE 2023.



DATE/TIME IN UTC IST=UTC + 0530

L: LOW PRESSURE AREA

WML: WELL MARKED LOW PRESSURE AREA

D: DEPRESSION (17-27 KT) DD: DEEP DEPRESSION (28-33 KT) CS: CYCLONIC STORM (34-47 KT)

SCS: SEVERE CYCLONIC STORM (48-63KT)
VSCS: VERY SEVERE CYCLONIC STORM (64-89 KT)

ESCS: EXTREMELY SEVERE CYCLONIC STORM (90-119 KT)

SuCS: SUPER CYCLONIC STORM (≥ 120 KT)

•	LESS	THAN	34	KT

6 34.47 KT 6 ≥ 48 KT

OBSERVED TRACK
FORECAST TRACK
CONE OF UNCERTAINTY

AREA OF MAXIMUM SUSTAINED WIND SPEED:

28.33 KT (52.61 KMPH)
34.49 KT (62.91 KMPH)
50.63 KT (92.117 KMPH)
≥ 64 KT (≥118 KMPH)

IMPACT	OV/ED	THE	CEA
IIVIPACI	UVER	INC	3EH

IMPACT OVER THE 3DA		
MSW (knot/kmph)	Impact	Action
28-33 (52-61)	Very rough seas	Total suspension of fishing operations
34-49 (62-91)	High to very high seas	Total suspension of fishing operations
50-63 (92-117)	Very high seas	Total suspension of fishing operations
≥ 64 (≥118)	Phenomenal	Total suspension of fishing operations

